

## Topic Chapter: Cultural Heritage

# Figure GC 16.2

UWF Grid Connection Study Area for Recorded Legally Protected Sites

Map Number: Map 1 of 1

#### Legend:

- Study Area Extents:
- UWF Grid Connection Construction Works Area
- 500m Study Area from the UWF Grid Connection Construction Works Area
- 2km Study Area from the Mountphilips Substation

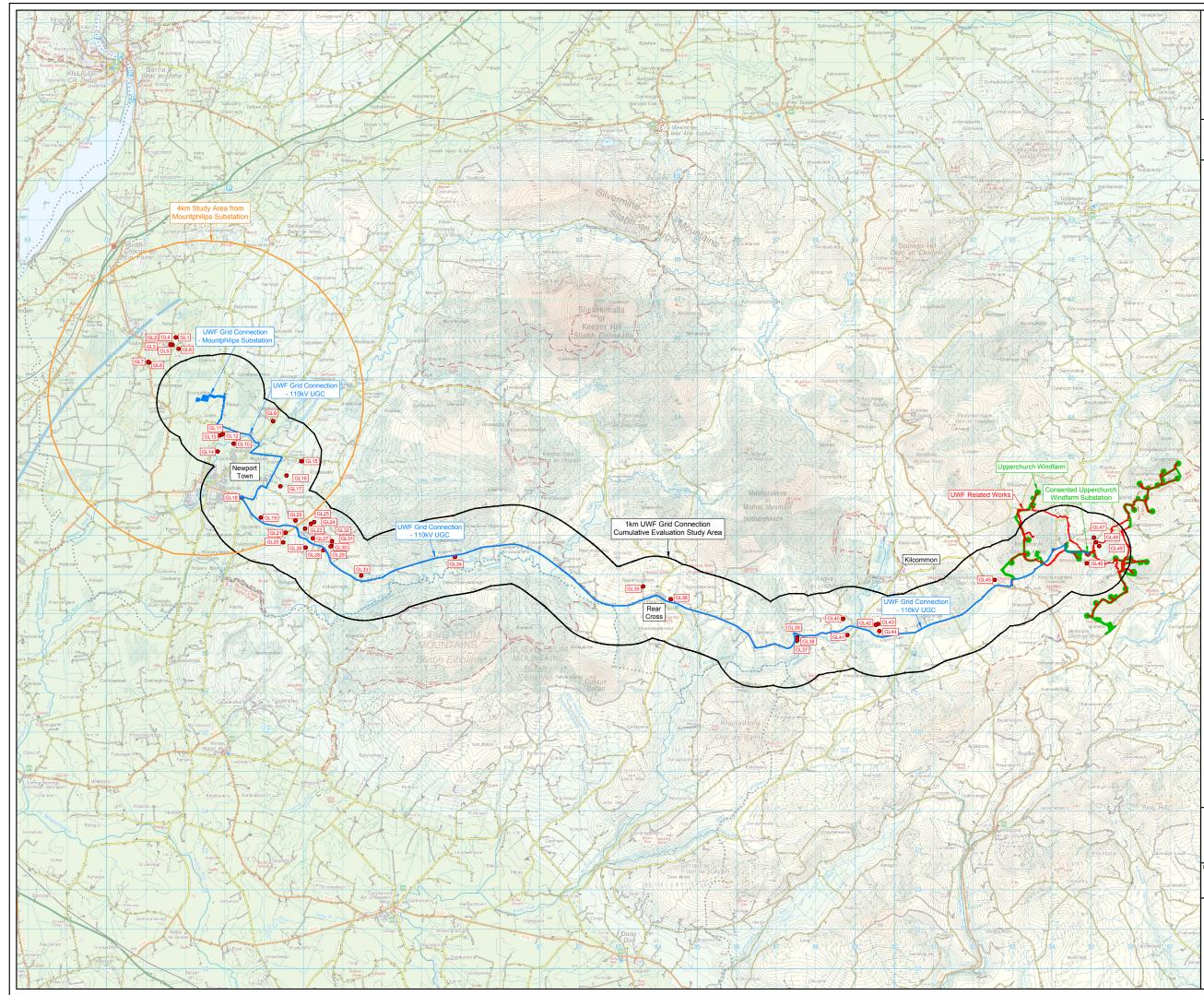
## Survey Results:

- Recorded Legally Protected Sites
- GL16 Recorded Legally Protected Sites Identification (Grid Connection)



#### Project:

Drawn by:	Checked by:	Date:	Sheet Size:
AB	PK	October 19	A3
Aoife Butler Ecopower Developments Ltd Zetec House, Purcellsinch Business Park, Kilkenny TEL: +353 56 7750140 MOB: +353 83 8805644			
ECOPOWER			



# Figure CE 16.2

UWF Grid Connection Cumulative Evaluation Study Area for Recorded Legally Protected Sites

Map Number: Map 1 of 1

#### Legend:

#### Subject Development:

UWF Grid Connection Construction Works Area

#### Study Area Extents:

- 1km Study Area from the UWF Grid Connection Construction Works Area
- 4km Study Area from the Mountphilips Substation

# Cumulative Evaluation Projects:

- UWF Related Works Construction Works Area
- Upperchurch Windfarm Construction Works Area

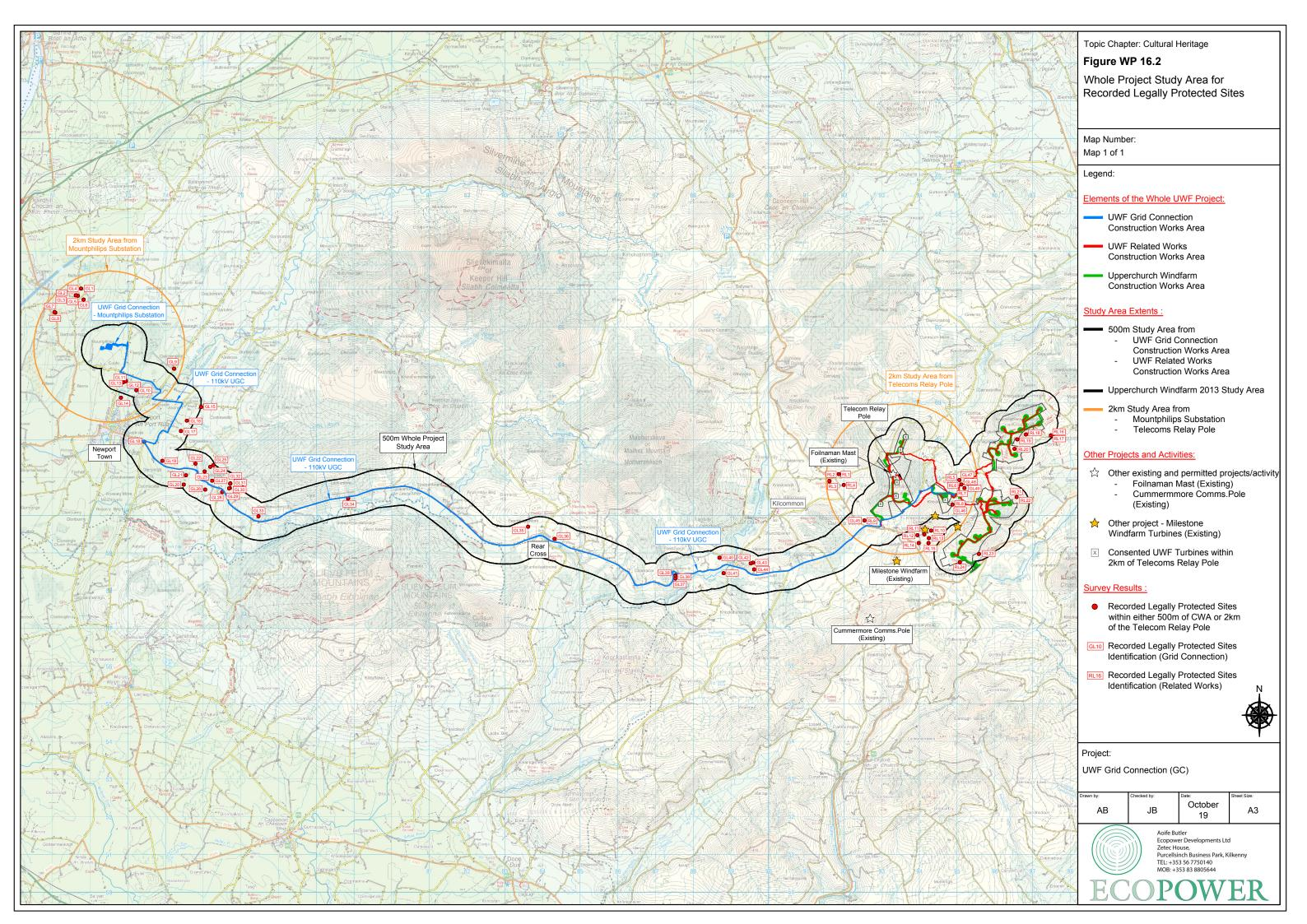
## Survey Results:

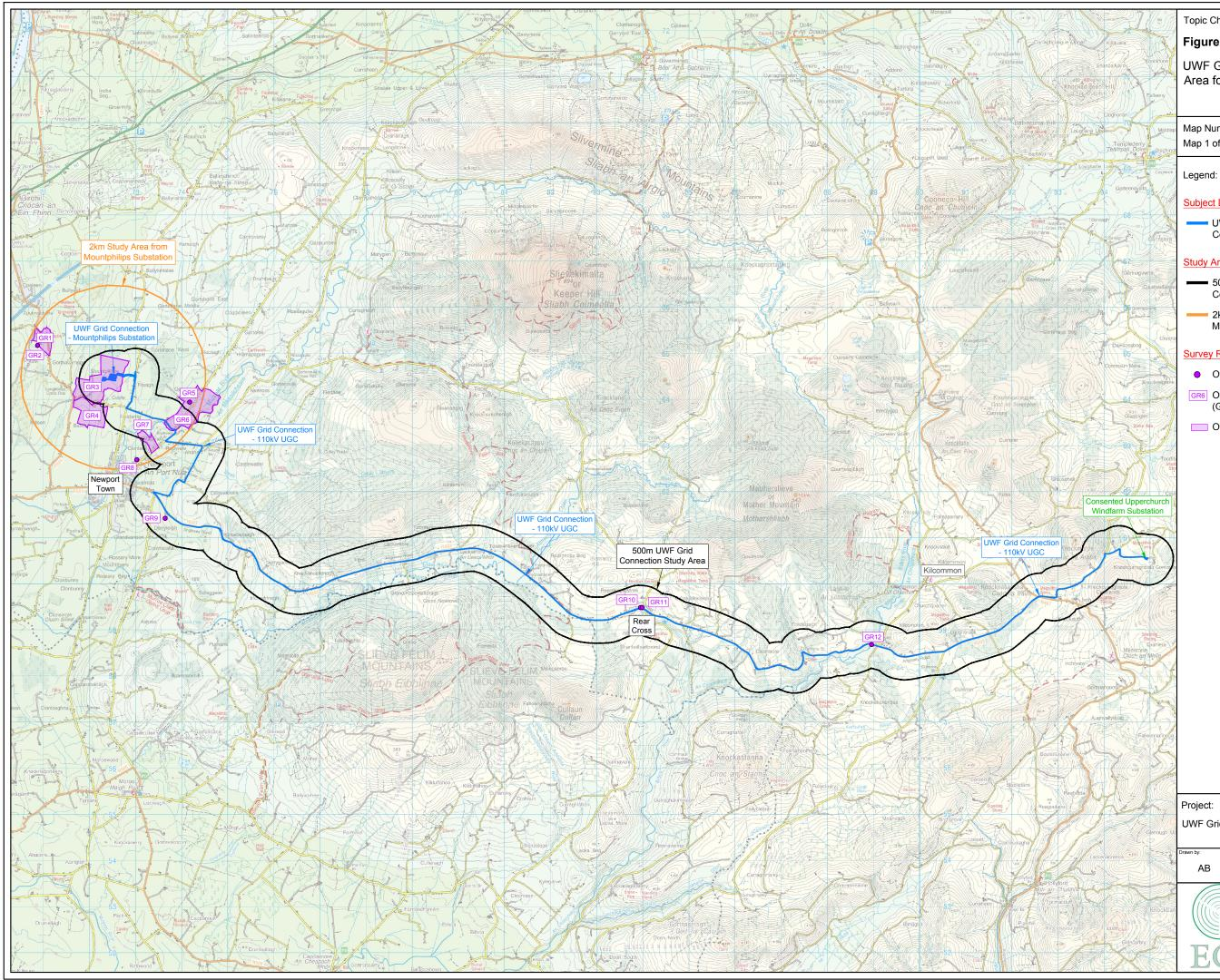
- Recorded Legally Protected Sites
- GL16 Recorded Legally Protected Sites Identification



## Project:

Drawn by:	Checked by:	Date:	Sheet Size:
AB	PK	October 19	A3
Aoife Butler Ecopower Developments Ltd Zetec House, Purcellsinch Business Park, Kilkenny TEL: +353 56 7750140 MOB: +353 88 8805644			
ECOPOWER			





Горіс	Chapter:	Cultural	Heritage

Figure GC 16.3

UWF Grid Connection Study Area for Other Recorded Sites

Map Number: Map 1 of 1

- Subject Development:
- UWF Grid Connection Construction Works Area

## Study Area Extents:

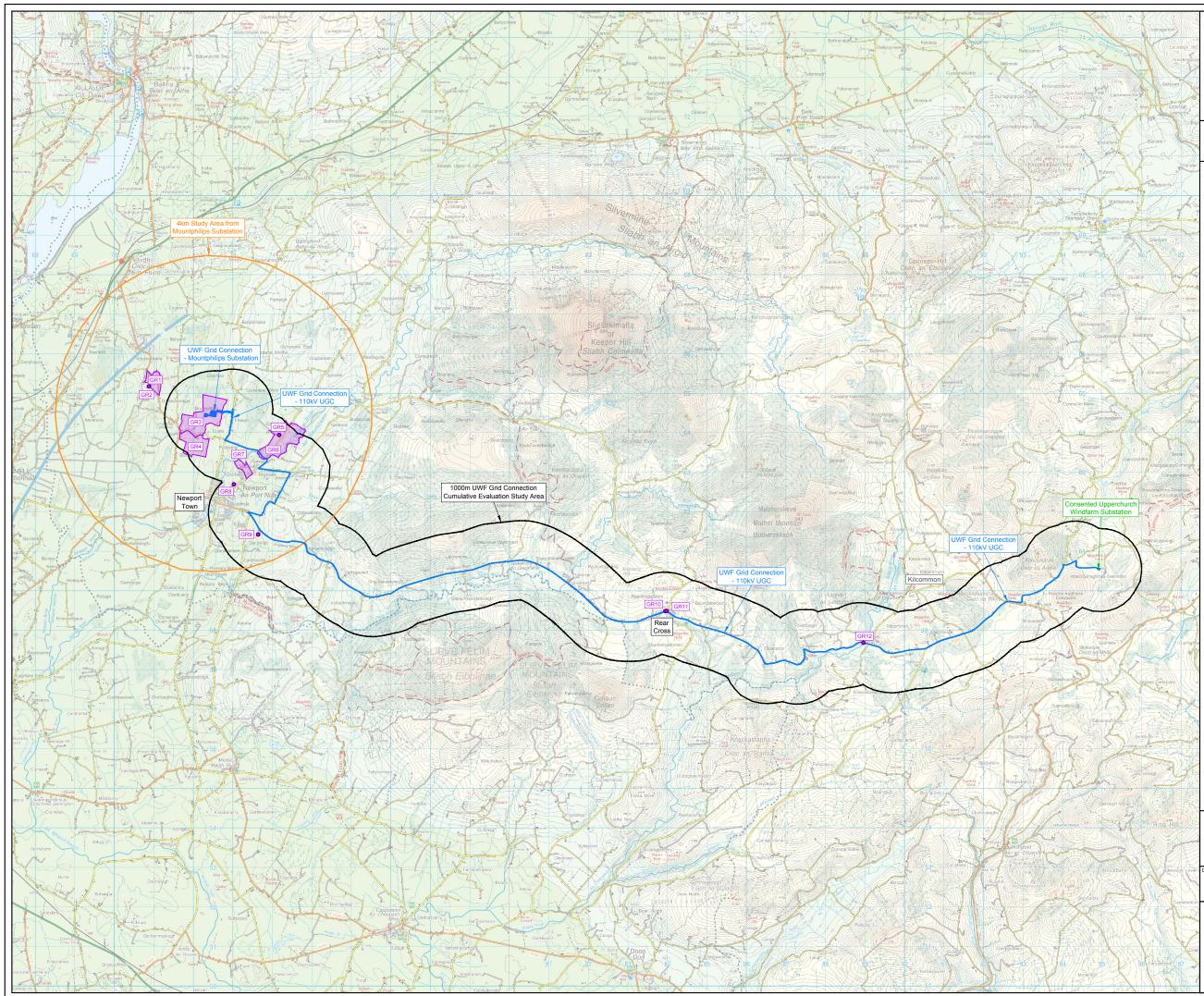
- 500m Study Area from the UWF Grid Connection Construction Works Area
  - 2km Study Area from Mountphilips Substation

# Survey Results:

- Other Recorded Sites
- GR6 Other Recorded Sites Identification (Grid Connection)
- Other Recorded Site Demesne



Drawn by:	Checked by:	Date:	Sheet Size:
AB	PK	October 19	A3
Aoife Butler Ecopower Developments Ltd Zetec House, Purcellsinch Business Park, Kilkenny TEL: +353 56 7750140 MOB: +353 88 8805644			
ECOPOWER			



# Figure CE 16.3

UWF Grid Connection Cumulative Evaluation Study Area for Other Recorded Sites

Map Number: Map 1 of 1

#### Legend:

- Subject Development:
- UWF Grid Connection Construction Works Area

## Study Area Extents:

- 1000m Study Area from the UWF Grid Connection Construction Works Area
- 4km Study Area from Mountphilips Substation

## Survey Results:

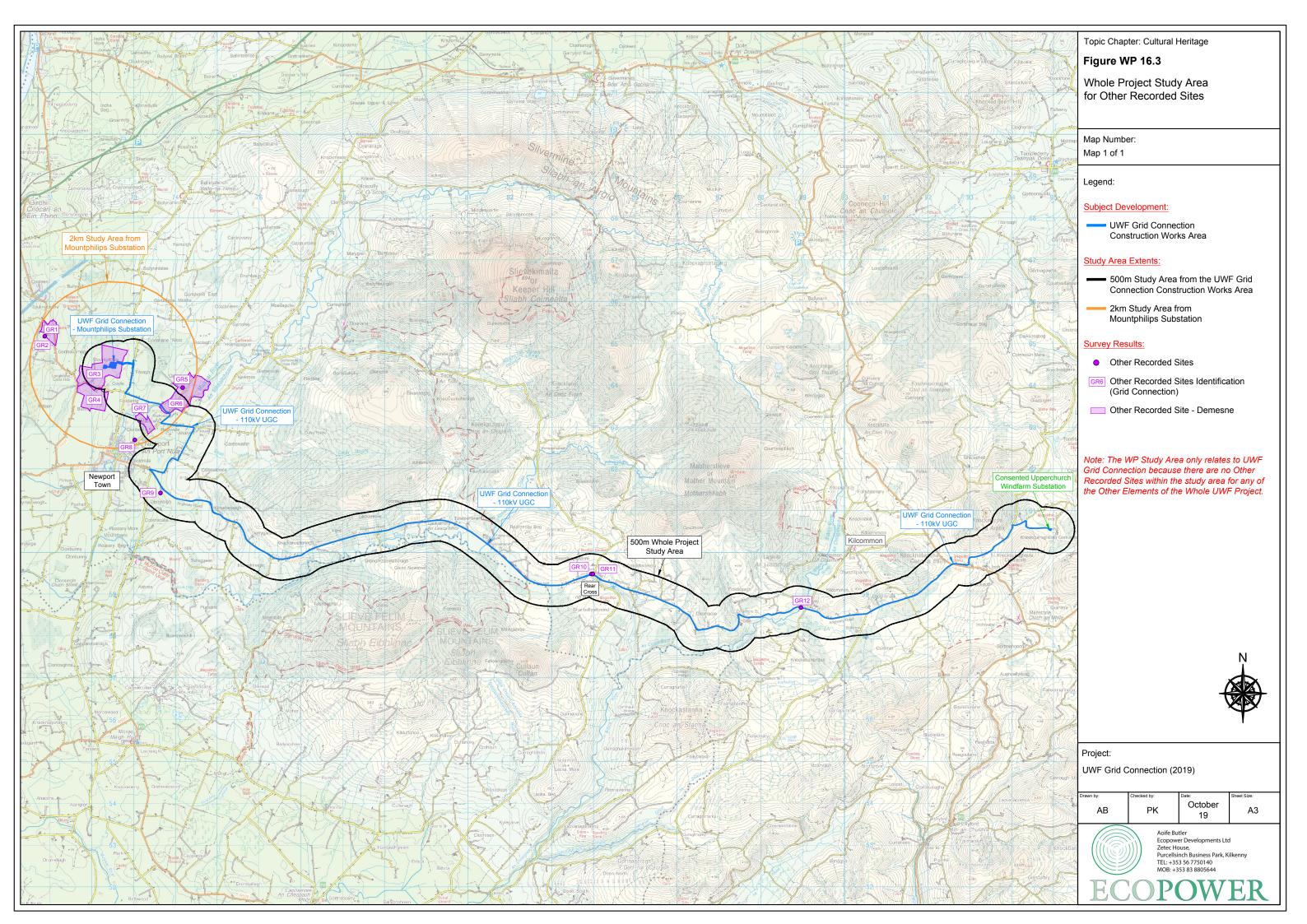
- Other Recorded Sites
- GR6 Other Recorded Sites Identification (Grid Connection)
- Other Recorded Site Demesne

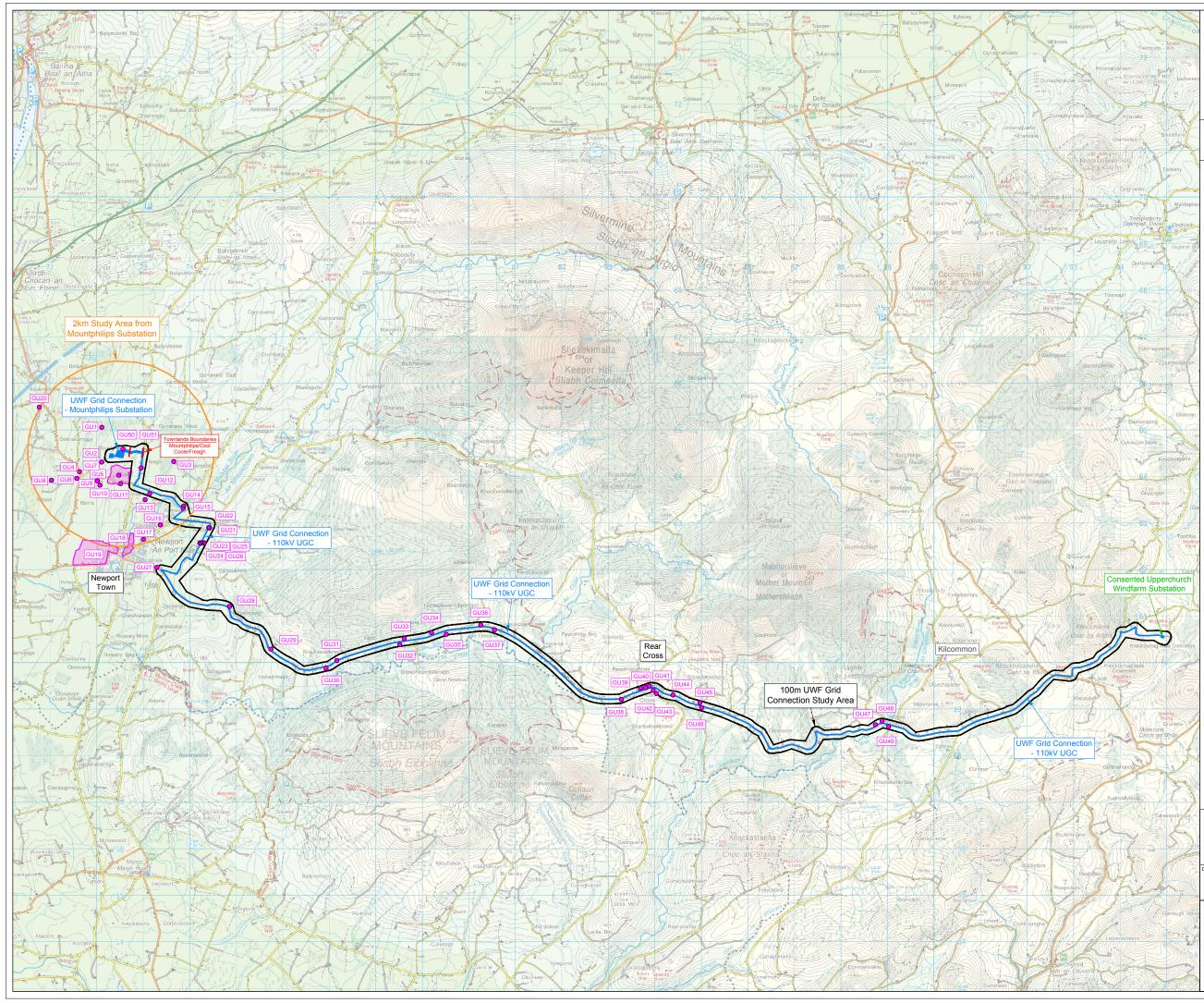
Note: No Other Recorded Sites within the study area for any of the Other Elements of the Whole UWF Project.



#### Project:

Drawn by:	Checked by:	Date:	Sheet Size:
AB	PK	October 19	A3
Aoife Butler Ecopower Developments Ltd Zetec House, Purcellsinch Business Park, Kilkenny TEL: +353 56 7750140 MOB: +353 88 8805644			
ECOPOWER			





## Topic Chapter: Cultural Heritage

# Figure GC 16.4

UWF Grid Connection Study Area for Previously Unrecorded Sites

Map Number: Map 1 of 1

## Legend:

## Subject Development:

UWF Grid Connection Construction Works Area

## Study Area Extents:

- 100m Study Area from the UWF Grid Connection Construction Works Area
  - 2km Study Area from the Mountphilips Substation

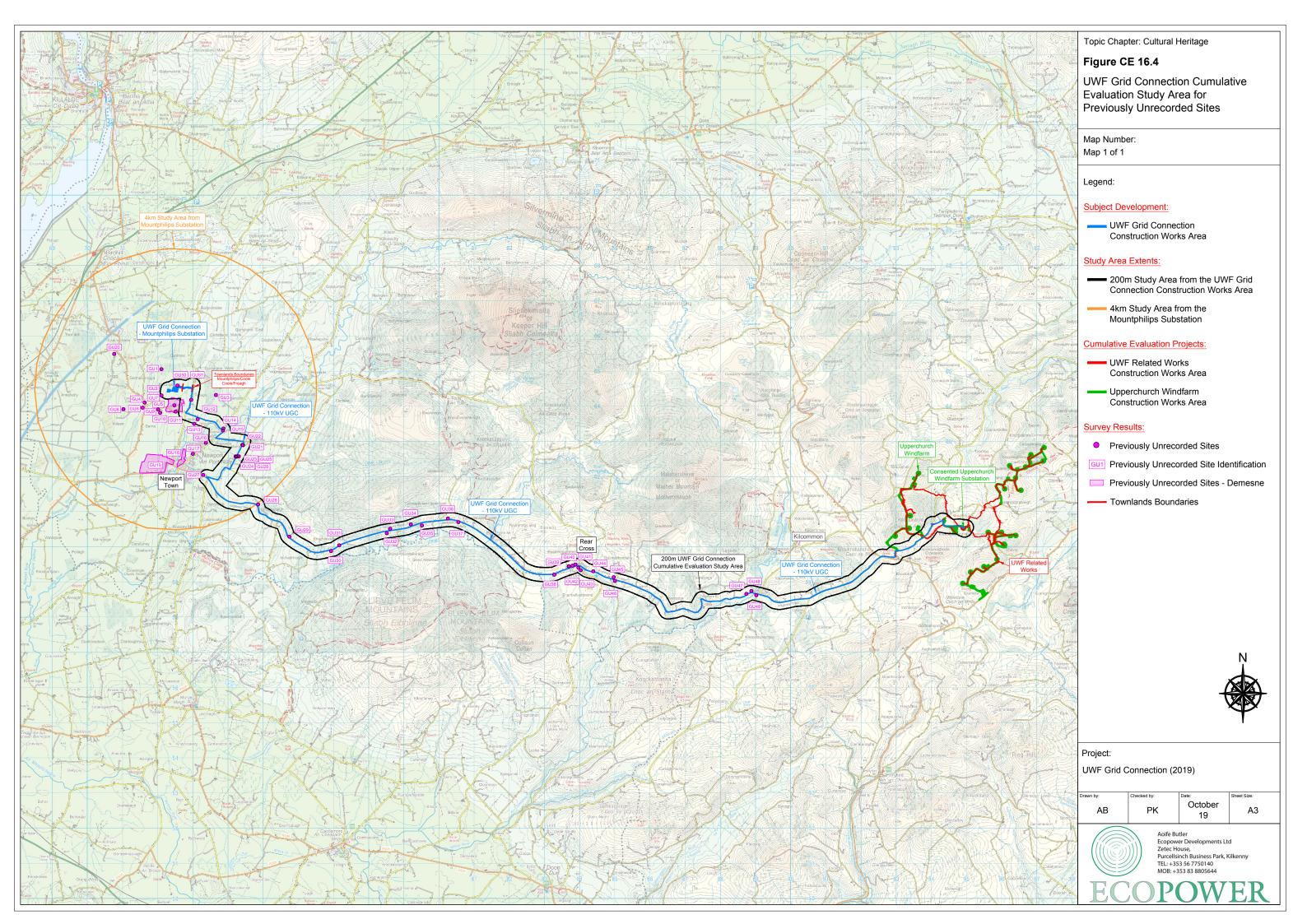
# Survey Results:

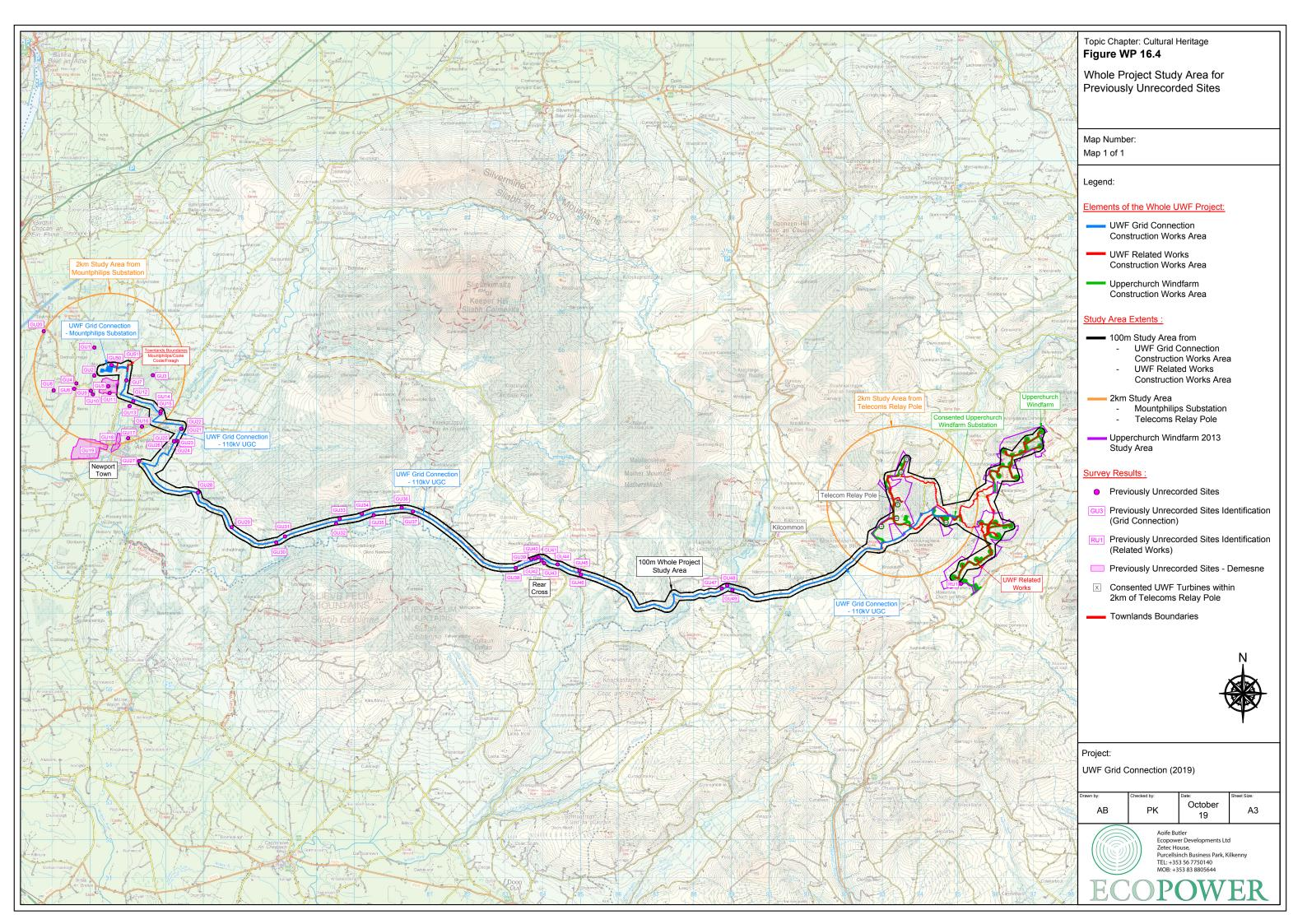
- Previously Unrecorded Sites
- Gut Previously Unrecorded Site Identification (Grid Connection)
- Previously Unrecorded Sites Demesne
  - Townlands Boundaries

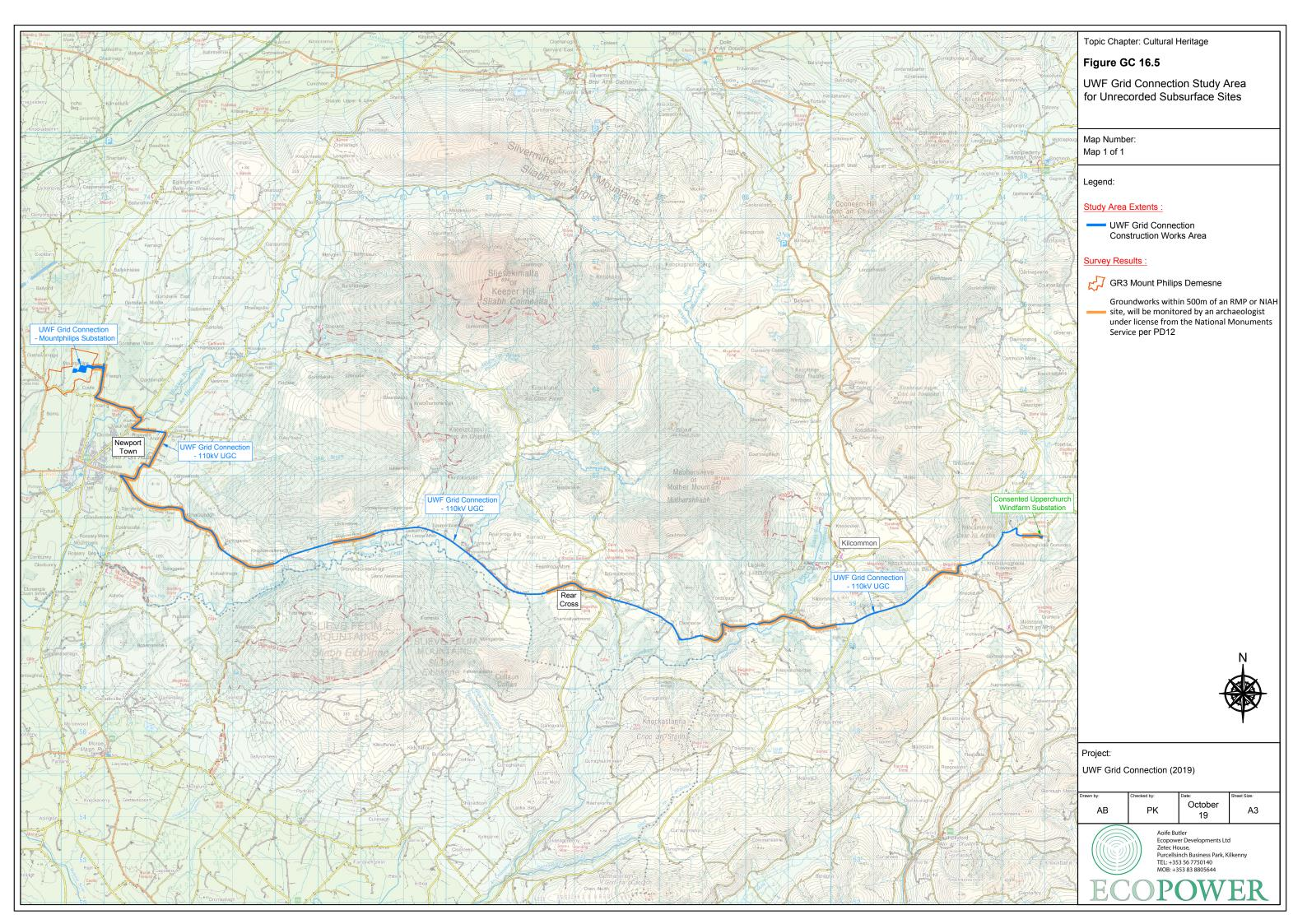


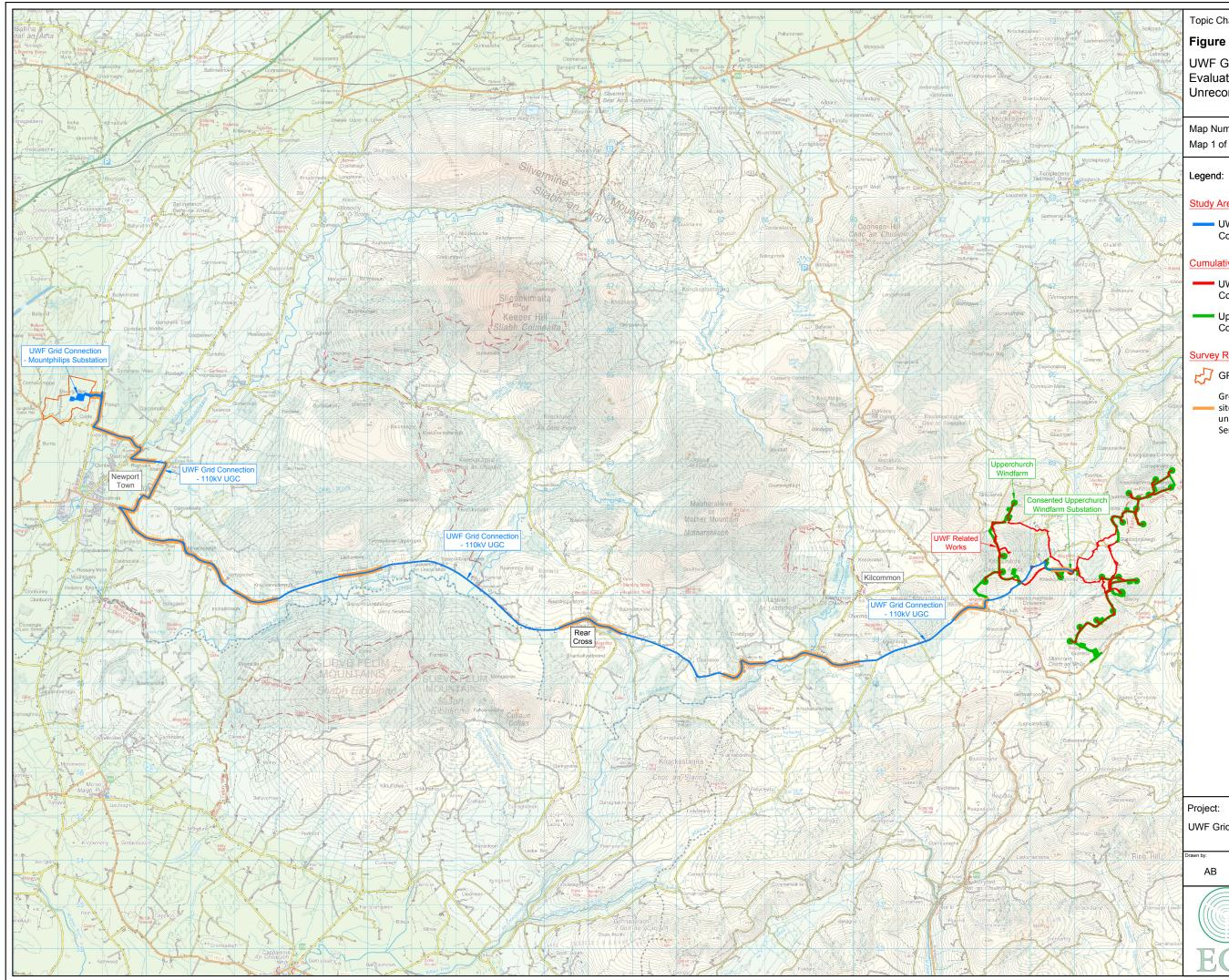
#### Project:

Drawn by:	Checked by:	Date:	Sheet Size:
AB	PK	October 19	A3
Aoife Butler Ecopower Developments Ltd Zetec House, Purcellsinch Business Park, Kilkenny TEL: +353 56 7750140 MOB: +353 88 8805644			
ECOPOWER			









Topic Chapter: Cultural Heritage

# Figure CE 16.5

UWF Grid Connection Cumulative Evaluation Study Area for Unrecorded Subsurface Sites

Map Number: Map 1 of 1

#### Study Area Extents:

UWF Grid Connection Construction Works Area

#### Cumulative Evaluation Projects:

- UWF Related Works Construction Works Area
- Upperchurch Windfarm Construction Works Area

# Survey Results:

- GR3 Mount Philips Demesne
  - Groundworks within 500m of an RMP or NIAH site, will be monitored by an archaeologist under license from the National Monuments Service per PD12



Drawn by:	Checked by:	Date:	Sheet Size:
AB	PK	October 19	A3
Aoife Butler Ecopower Developments Ltd Zetec House, Purcellsinch Business Park, Kilkenny TEL: +353 56 7750140 MOB: +353 88 8805644			
ECOPOWER			

